





# Impact of High Resolution Atmospheric forcing on Circulation Variability within a Regional Model for the Mississippi Sound and Bight

<u>Chudong Pan<sup>1</sup></u>, Michael Dinniman<sup>2</sup>, Patrick Fitzpatrick<sup>3</sup>, Yee H. Lau<sup>3</sup>, Eileen Hofmann<sup>2</sup>, Jerry Wiggert<sup>1</sup>

1. Division of Marine Science, The University of Southern Mississippi

2. Center for Coastal Physical Oceanography, Old Dominion University



3. Geosystems Research Institute (GRI), Mississippi State University.



GOM-OSESC 02/09/2016 OLD DOMINION UNIVERSITY

Background

## **Motivation**

- A determinant factor for the material exchange between the Mississippi Sound and Bight is the local circulation.
- The ocean circulation and water properties of the Mississippi Sound and Bight are sensitive to meteorological forcing, such as wind, precipitation, evaporation, and heat fluxes.
- An accurate meteorological data set with high spatial and temporal resolution is essential to drive the CONCORDE synthesis model.
- Question: How different would it be if the model is driven by a high resolution forcing or a low resolution forcing? What is the impact of high resolution forcing on local circulation and material exchange between the Mississippi Sound and Bight?

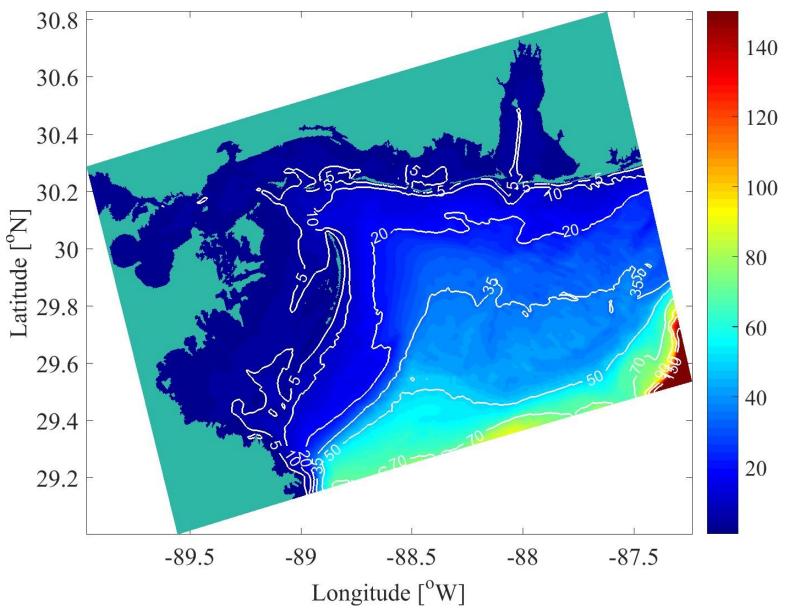
#### Mississippi Sound, Mobile Bay and Mississippi Bight



## Regional Ocean Modeling System (ROMS)

- Initial conditions: derived from 1km Gulf of Mexico Navy Coastal Ocean Model (GOM NCOM);
- Boundary conditions: nested with GOM NCOM;
- Grid horizontal resolution: ~
   <u>400m</u>; Vertical grid: 24 level of terrain-following coordinate;
- ➤ Model run: 01/01/2014- Now.
- Surface forcing: low resolution (~30km) North America
   Regional Reanalysis (NARR) vs
   high resolution (~1km)
   CONCORDE Meteorological
   Analysis (CMA)

CONCORDE Model Domain and Topography



Model

### NARR vs CMA

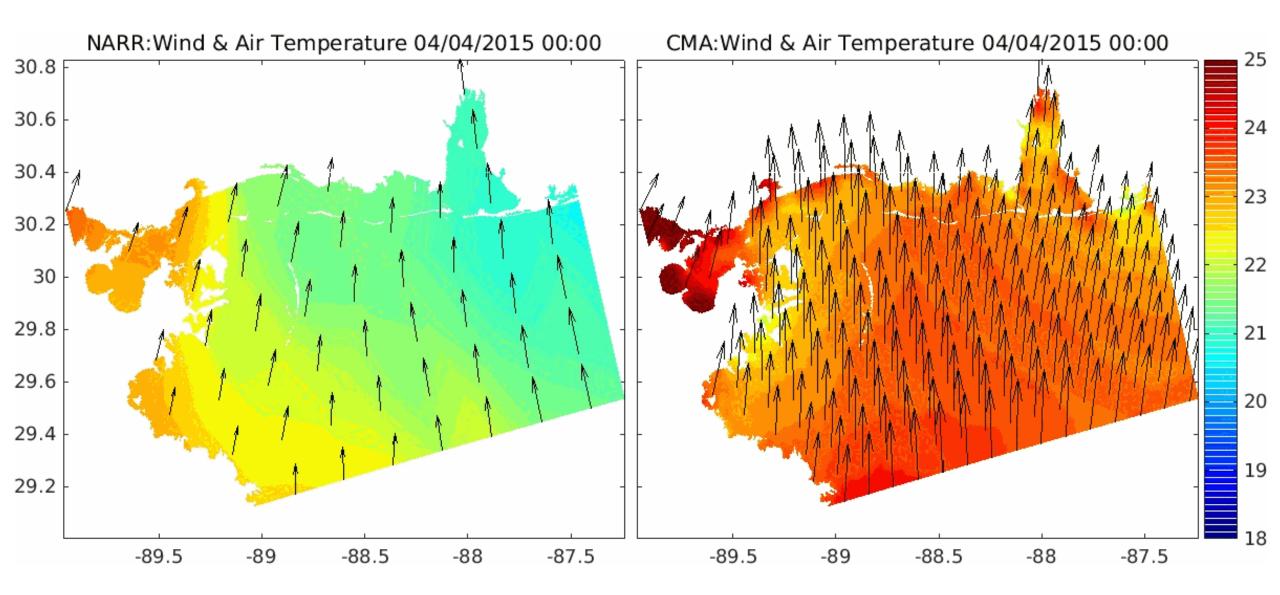
North America Regional Reanalysis (NARR):
➢ Long term regional meteorological reanalysis from NCEP, assimilating observations from different platforms;

Spatial resolution – 30 km;
Temporal resolution – 3-

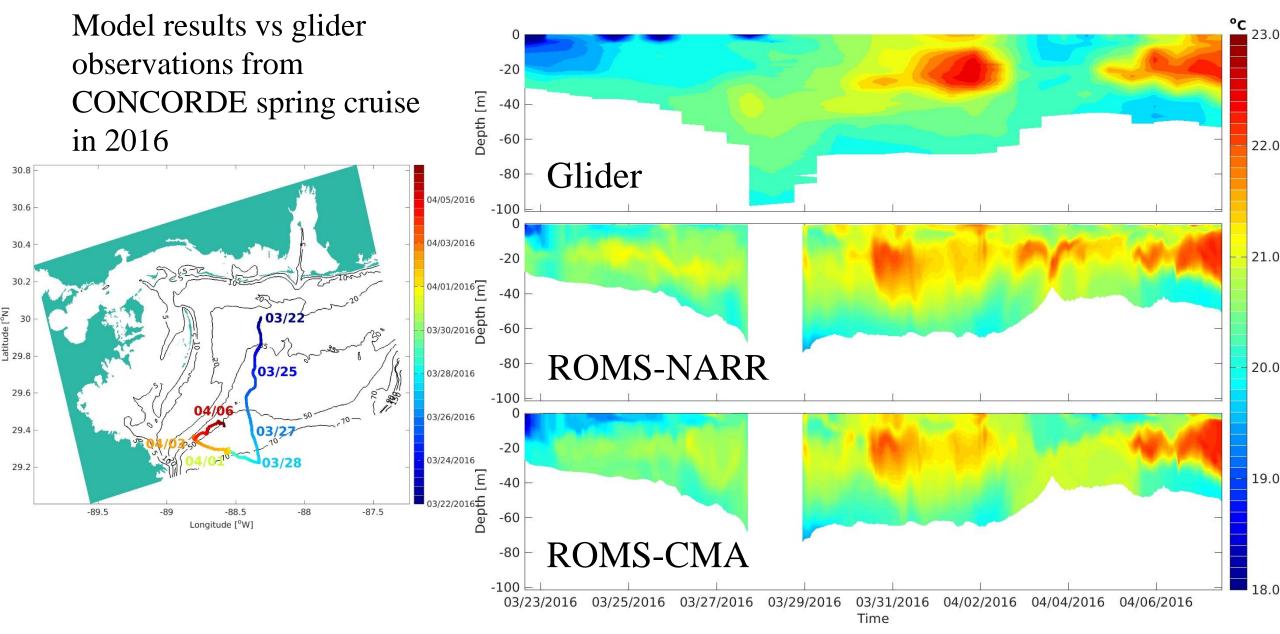
hourly.

**CONCORDE** Meteorological Analysis (CMA): ► A blend of products from **Real-Time Mesoscale** Analysis (RTMA), North America Mesoscale Forecast System (NAM), The Next Generation Weather Radar (NEXRAD), Advanced Very High Resolution Radiometer (AVHRR) > Spatial resolution – 1 km;  $\succ$  Temporal resolution – 1hourly.

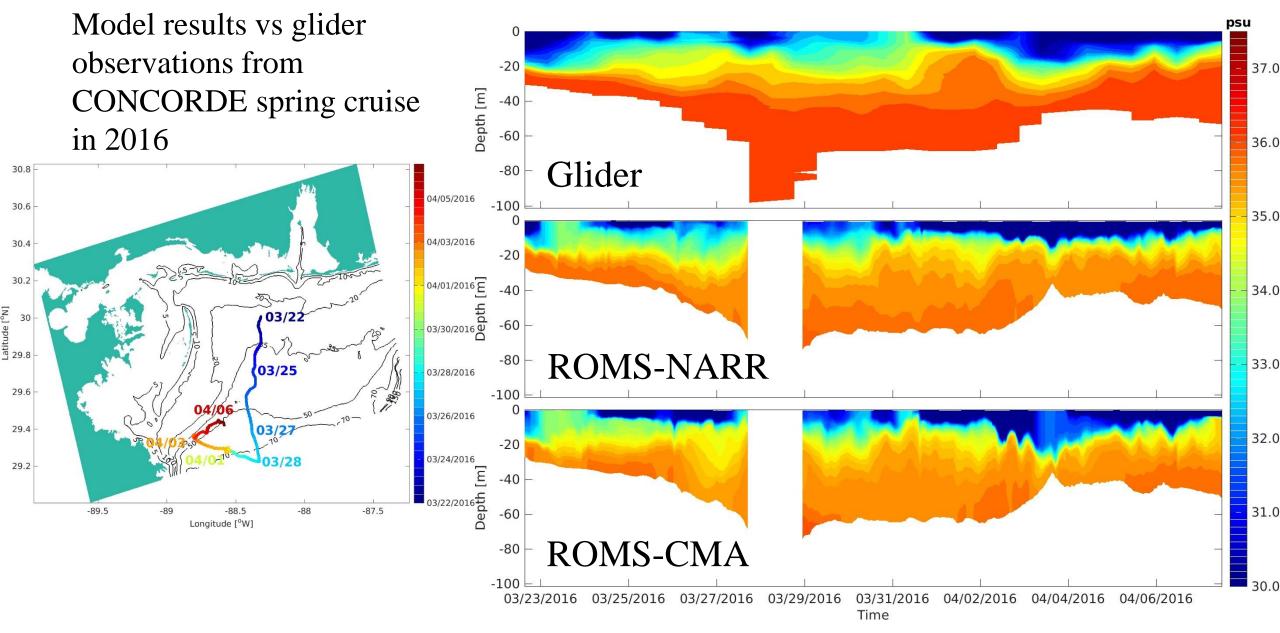
## NARR vs CMA

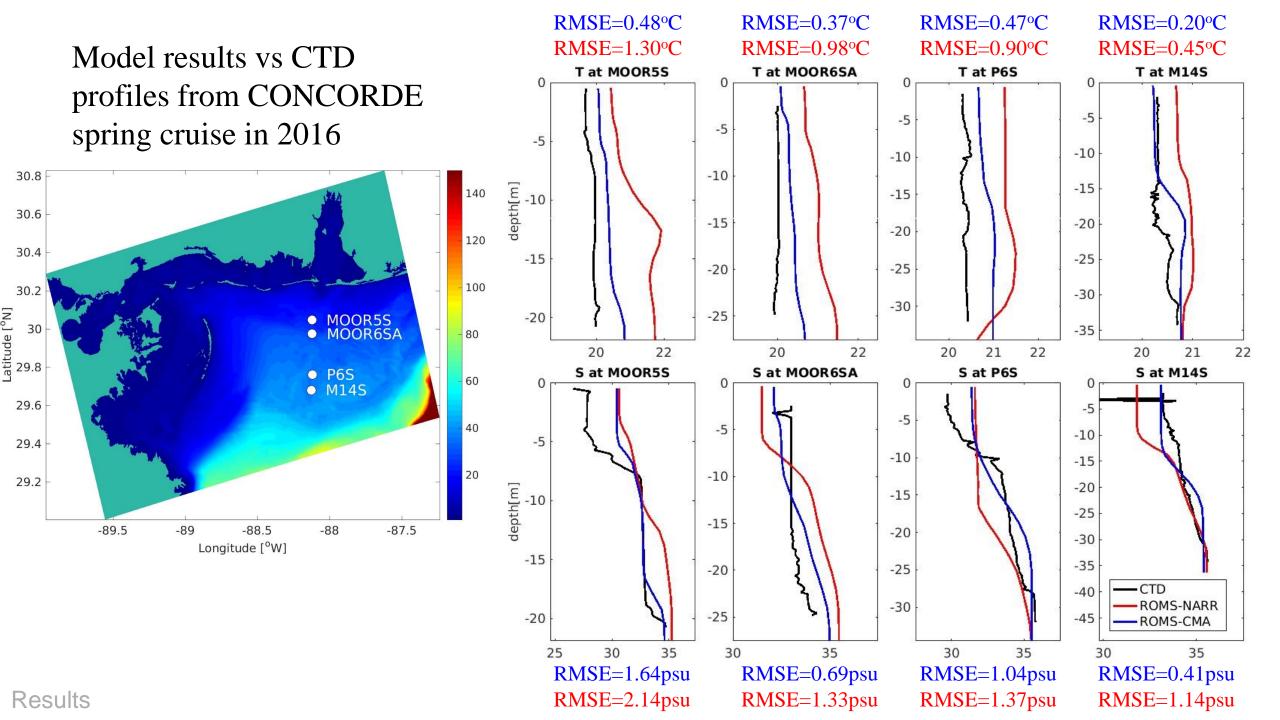


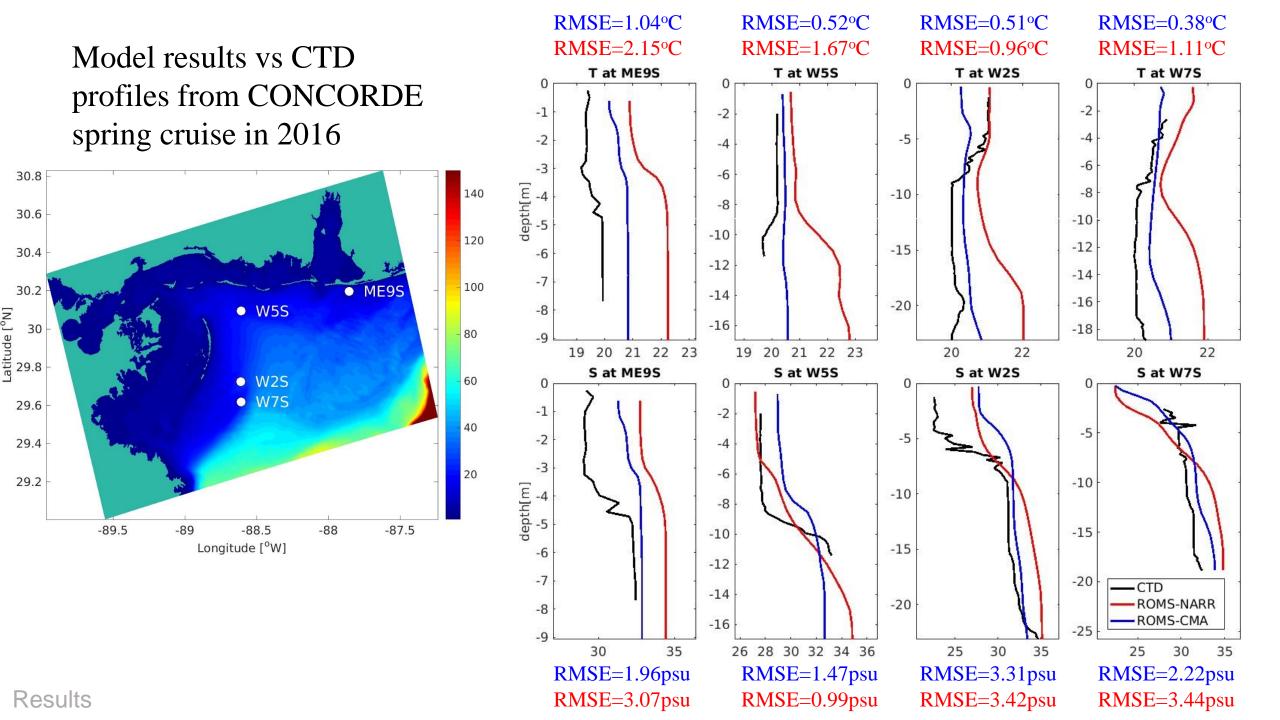
#### Results

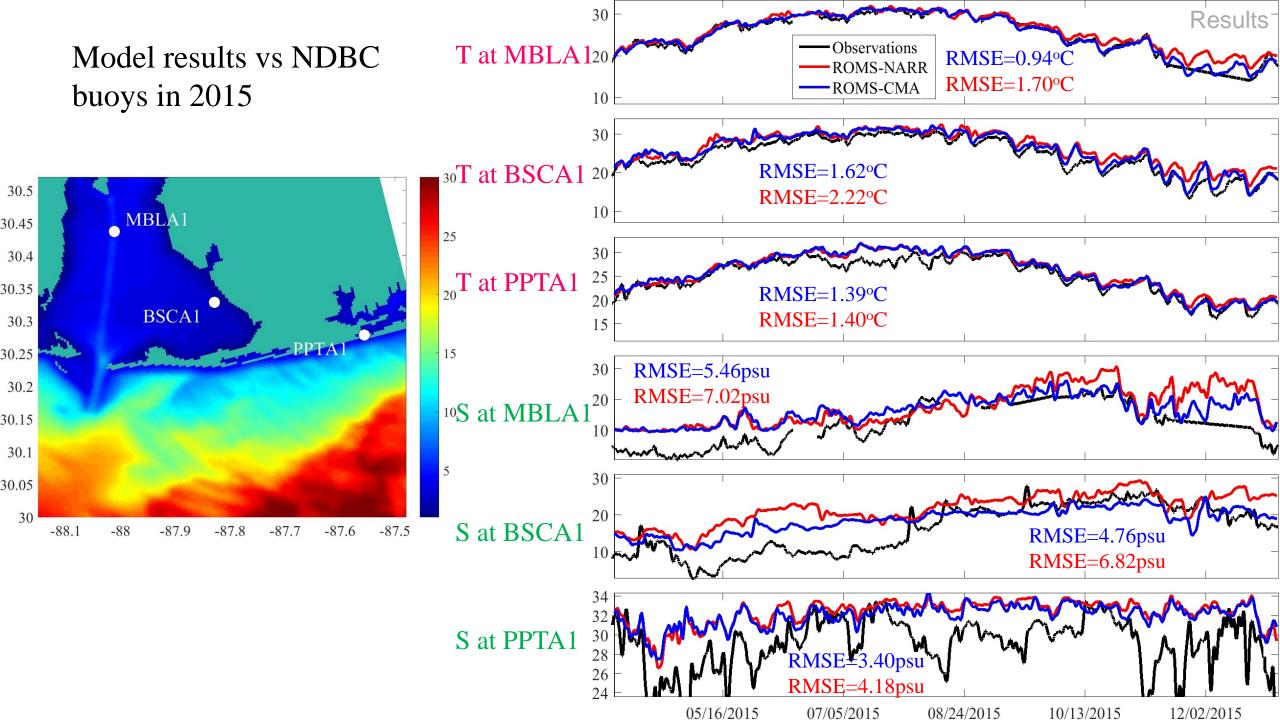


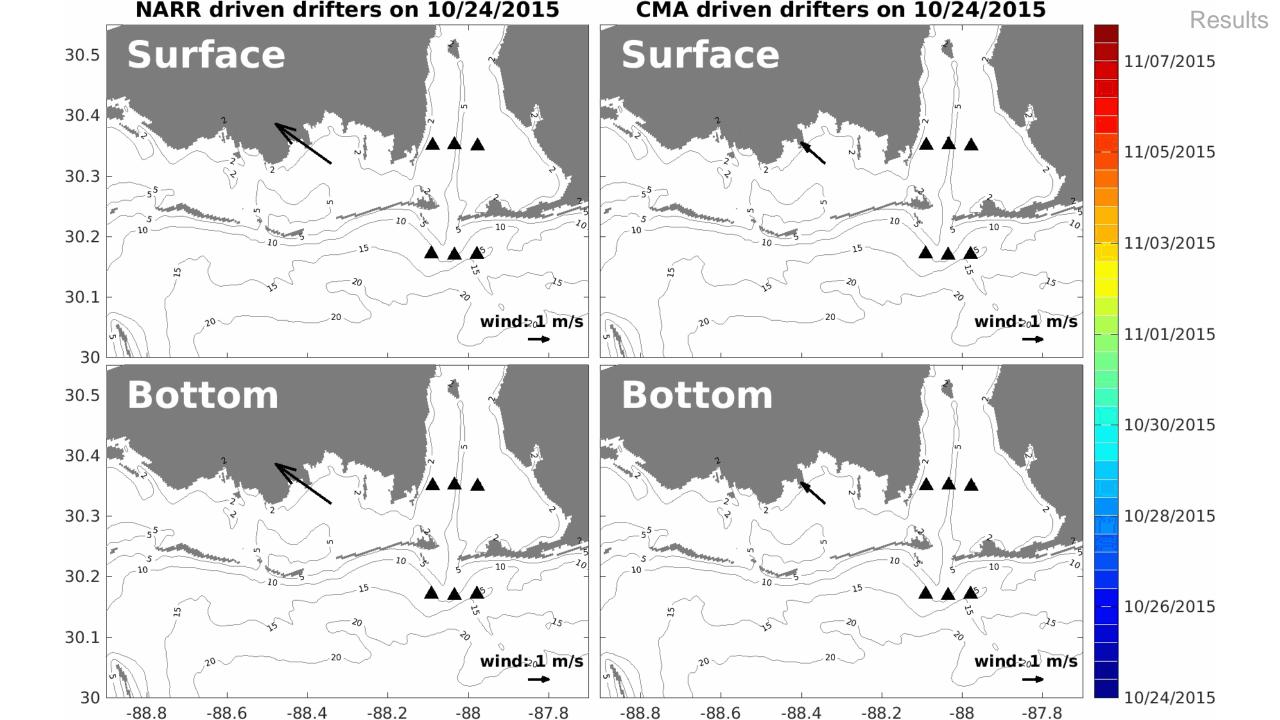
#### Results

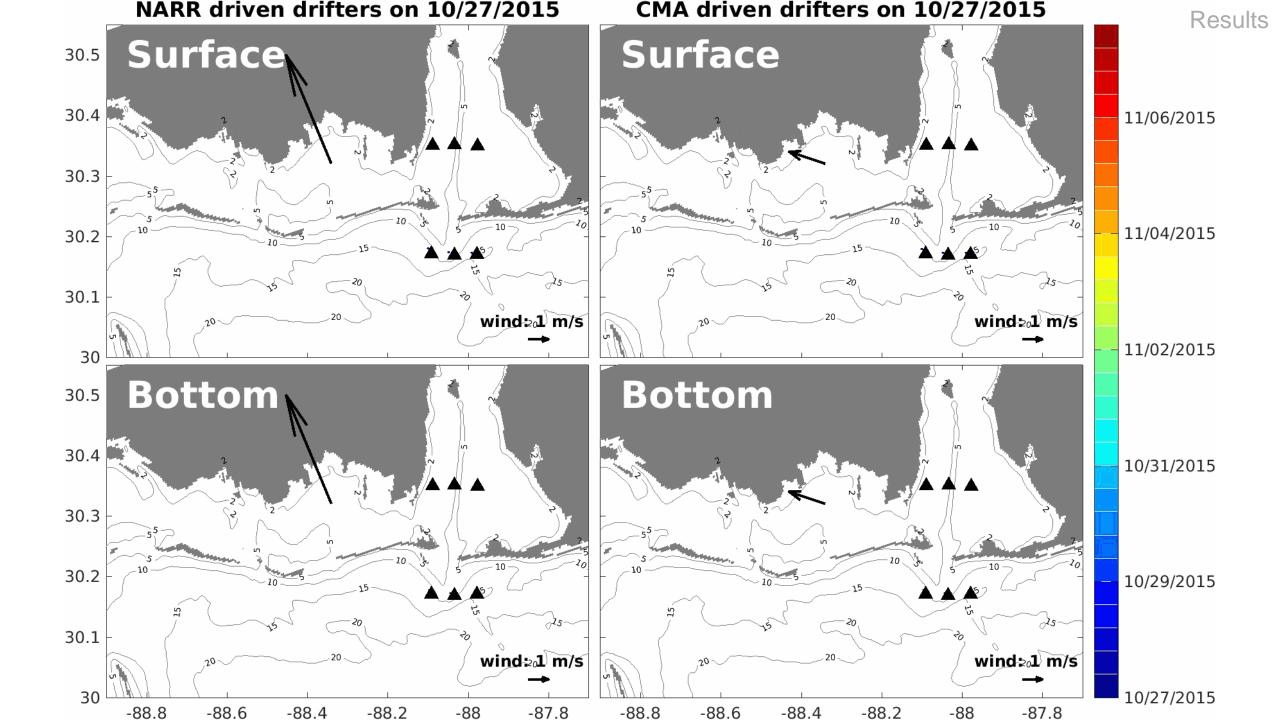


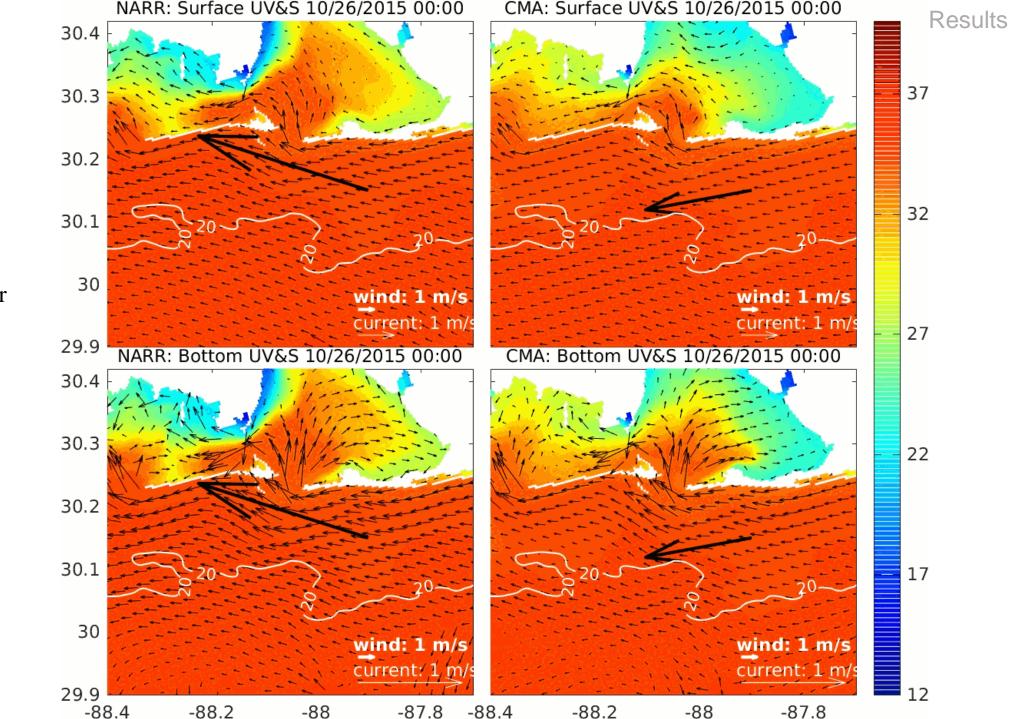






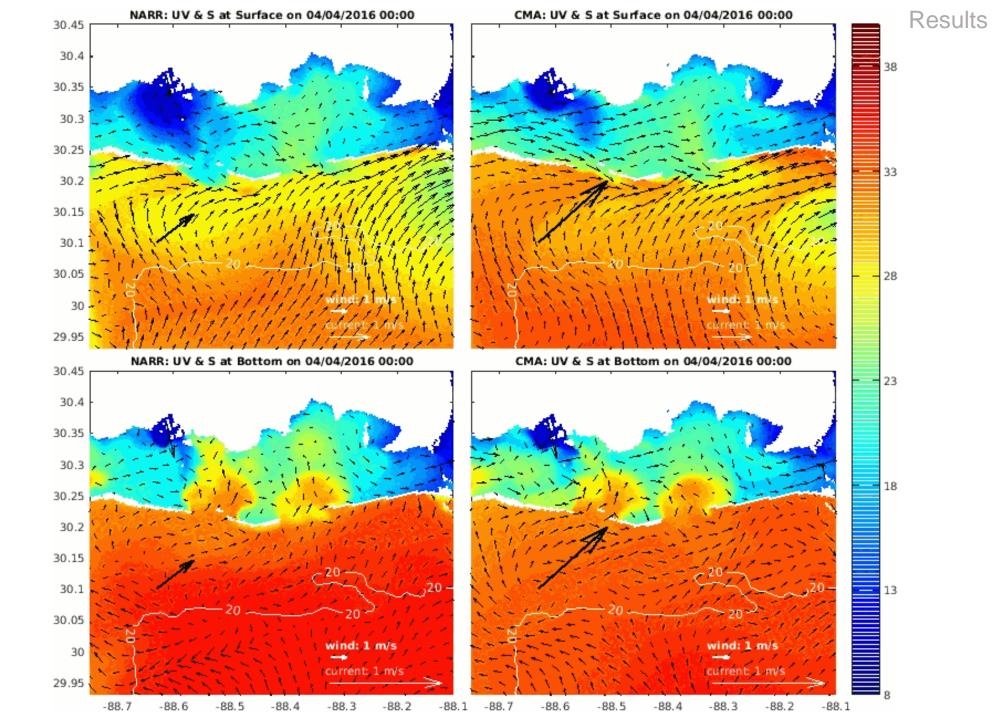






 $\blacktriangleright$  Post remnants of tropical storm Patricia (10/27/2015), the wind direction rotated suddenly, and the fresh water rushed out of the Main Pass. The plume is stronger if the model is driven by high resolution CMA forcing.

In the beginning of April 2016, the wind direction rotated in a clockwise direction. Model driven by CMA shows higher mixing rate.



#### Summary

- 1) Model-observation comparisons suggest that the model performance is improved by high resolution CMA forcing.
- 2) Drifters experiments show that the trajectory of the drifters is very sensitive to the wind direction and magnitude. Because of the higher frequency of wind variation in CMA forcing, the drifters show very different paths compared with the drifters driven by NARR forcing, suggesting a strong impact of high resolution forcing on material transport in and out of the Mississippi Sound and Bight.
- 3) The freshwater plume coming out of the Mobile Bay post Hurricane Patricia is stronger when the model is driven by CMA forcing. The model driven by CMA forcing displays a higher mixing rate compared with the model results derived from NARR forcing.

## Acknowledgements

- This research was made possible by a CONCORDE grant from The Gulf of Mexico Research Initiative. Data are publicly available through the Gulf of Mexico Research Initiative Information & Data Cooperative (GRIIDC) at <u>https://data.gulfresearchinitiative.org/data/R4.x260.000:0031</u> and <u>https://data.gulfresearchinitiative.org/data/R4.x260.000:0017</u>.
- We thank Naval Research Laboratory (NRL) for providing NCOM data at: <u>https://data.gulfresearchinitiative.org/data/R4.x260.206:0001</u>.
- The RTMA forcing was downloaded from: <u>https://nomads.ncdc.noaa.gov/data/ndgd/</u>.
- The NAM data was downloaded from: <u>http://nomads.ncdc.noaa.gov/data/meso-eta-hi/</u>.
- The NEXRAD data was downloaded from: <u>https://www.ncdc.noaa.gov/nexradinv/chooseday.jsp?id=klix</u> and <u>https://www.ncdc.noaa.gov/nexradinv/chooseday.jsp?id=kmob</u>.
- The AVHRR data was downloaded from: <u>http://cwcgom.aoml.noaa.gov/thredds/ncss/grid/AVHRRSST/SST.nc/dataset.html</u>
- The NARR data was downloaded from: <u>https://nomads.ncdc.noaa.gov/thredds/catalog/narr-a/</u>.
- The river discharge data was downloaded from USGS: <u>http://waterdata.usgs.gov/nwis</u>.
- Special thank goes to Dr. Mustafa Cambazoglu at USM for fruitful discussions and help.
- We thank all CONCORDE personnel that contributed to the scientific cruises effort.

Thank you! Questions?